Loksewa Mandal's

Dadasaheb Dhanaji Nana Choudhari Samajkarya Mahavidyalaya

Malkapur, Dist. - Buldana

College Code - 328 Office - Mukatainagar Road, MALKAPUR - 443101, (M.H.), P.B.No.35, Ph. 07267 - 223212

Outward No./ D.D.N.C./ SKM/ 7-(-4/ 20

Date 14/12/2021

Criteria 7.1.4:	Water conservation facilities available in the Institution. Rain water harvesting Borewell /Open well recharge			
	3. Construction of tanks and bunds			
	4. Waste water recycling			
	5. Maintenance of water bodies and distribution system in the			
	campus			
Findings of DVV	Provide Geo tagged photographs of the Rain water harvesting Borewell /Open well recharge Construction of tanks and bunds Waste water recycling Maintenance of water bodies and distribution system in the campus for 2020-21. Provide Bills for the purchase of equipment for the Rain water harvesting Borewell /Open well recharge Construction of tanks and bunds Waste water recycling Maintenance of water bodies and distribution system in the campus for 2020-21.			
Response/	1) Geotagged photos of Rain water harvesting Borewell /Open			
Clarification	well recharge Construction of tanks and bunds Waste water			
	recycling Maintenance of water bodies and distribution system ar			
	attached. (Appendix-I)			
2	2) Invoice/ Bills for the purchase of equipment's for the facilities			
	created under this metric are attached. (Appendix-II)			

IQAC Coordinator NAAC - Coordinator, D.D.N.C.College of Social Work, Malkapur, Dist. Buldana. O SEAL O CON O CON

Principal
Officiating Principal,
O. D. N. C. College of Social Work
Malkapur; Dist. - Buldana,

Appendix-I

Rain Water Harvesting




W622+VRJ, Malkapur, Maharashtra 443112, India

Latitude 20.902236666666667

Local 01:28:20 PM GMT 07:58:20 AM Longitude 76.202073333333333°

Altitude 227.7 meters Wednesday, 12-15-2021



Latitude 20.902384999999995

Local 02:20:15 PM GMT 08:50:15 AM Longitude 76.20152°


Altitude 248.4 meters Wednesday, 12-15-2021

Open Well/ Borewell Recharge






Construction of Tanks and Bunds



Latitude 20.9021683333333332°

Local 01:47:05 PM GMT 08:17:05 AM Longitude 76.20181333333333°


Altitude 247 meters Wednesday, 12-15-2021



Latitude 20.9024033333333336

Local 02:20:03 PM GMT 08:50:03 AM Longitude 76.2015866666666°

Altitude 245.7 meters Wednesday, 12-15-2021





W644+W3Q, Kund Budruk, Maharashtra 443112, India

Latitude 20.9081861°

Local 02:25:58 PM GMT 08:55:58 AM Longitude **76.2064469°**

Altitude 0 meters Wednesday, 12-15-2021 Maintenance of Water Bodies and Distribution System in the campus






V6MF+G26, Buldana, Maharashtra 443101, India

Latitude 20.8851747°

Local 02:22:11 PM GMT 08:52:11 AM Longitude **76.2238312°**

Altitude 0 meters Wednesday, 12–15–2021



Latitude 20.902371666666667°

Local 02:20:18 PM GMT 08:50:18 AM

Longitude 76.20153499999999°

Altitude 249.7 meters Wednesday, 12-15-2021

Appendix-II





02

गजानन इलेक्ट्रिकल्स

बुलडाणा रोड, मलकापूर - 443 101

かのかはし श्री दादासाह्य द्यगाजी कालाजी चीयरी समामकाय विदयालय R. 192129

मालाचा तपशिल	नग	दर	रु. पैसे
42 3. मटेलू मिरी	900	500	600)
42 3x, ((a)	25	92)	250
12 केपली हो	(5	इर)
1x1/2 32 2	3	20)	(0)
1×42 31- (100)	8	29)	(2)
1742 2541	3	950	SC
1742 92	3	e	20
1/2 th	92	90	980
1°34-(10a)	Eq	210	982
1'37, 21	7	38	922)
- रपियागले	27	20)	Tro)
अ. मेर्जिया १००×	3	60	280)
	1	A CONTRACTOR	
			2802)
		एकूण	

P.S.ROLL घेणाराची सही





Mos 9881222315 R: (3) 222315, 225315 (m) 222915






गजानन डलेक्ट्रिकल्स

मध्यितालय बुलडाणा रोड, मलकापूर - 443 101 भी दादासाष्ट्रक धानाजी जानाजी न्योधरा समाग्काम मध्यम R. 092129 Coy2117 290 9028660885 पैसे दर मालाचा तपशिल नग 9280) 390) 8 32X8 43XYY 2220) 964 92 Y2 3t. 41 9004 344 3500) W80 75mm 7547 4154 3920 9000 gomm asixn 920) 92 90 (UCG) 32mg E0) 3 8 BE MTA 4 32 94413 1' PY (BEIN 230 994 SOXYS ZIFAT 330 E 30X75 ZZYUC 230 8 90 एएको 340 8 CPUC 372011270 das 28 (81 1' C 1969 940 30 12 87 (94) 9500

> PS.KOLY घेणाराची सही

1/2 Sir hey



28